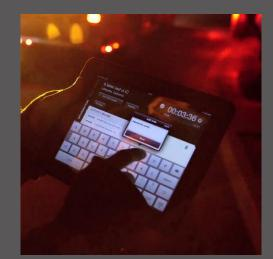


Tablet Command

FDIC - Tall Buildings Conference







William Pigeon

CEO & Co-Founder, Tablet Command

Former Assistant Fire Chief, Contra Costa County Fire Protection District (CA)

Dave Franklin

Product Specialist, Tablet Command

Assistant Fire Chief, Ret. - San Francisco Fire Department







Tablet Command Was Born due to a Tragic Accident

Tablet Command was founded by Will and Andy, who worked together at Contra Costa County, CA Fire



Will Founder, CEO



Andy Founder, CDO





NOTIFICATION

Tablet Command delivers notifications to firefighters faster than Station Alerting by up to 60 seconds.



REAL-TIME INCIDENT MANAGEMENT

Managing an incident in Tablet Command is available to all users in real-time providing the most up to date situational awareness.

CUSTOMIZABLE STANDARD

Mapping, Checklists, Templates, Units are all fully customizable on a standardized solution that scales.

DATA AGGREGATION UNDER ONE PANE

Integrate with anything including CAD, GIS Data, vehicle location, drones, staffing and real-time video..



In use today, on every call.

- ~33,000 Users and Growing
- Over 170,000 Managed Incidents
- +800 Agencies
- +22,000 CAD Incidents per day
- +14,000 shared vehicle locations
- Developed by Firefighter for Firefighters in 2012
- Many staff are current or former fire safety professionals





Some of our customers

Large metros and mid-size departments spanning US and Canada

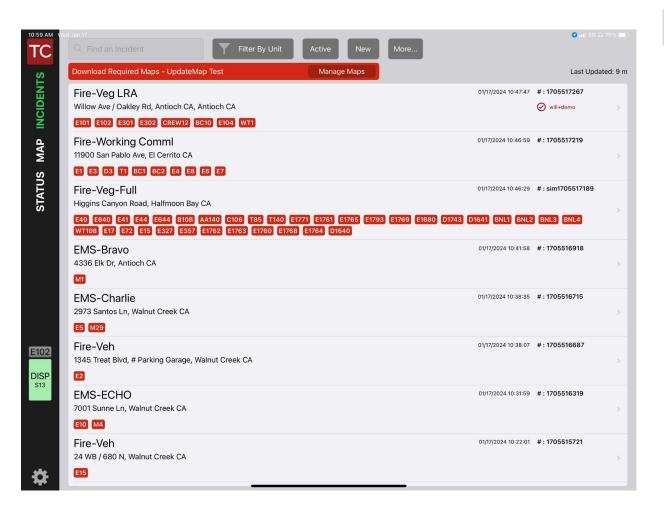




CAD Integration and Notification

Receive notifications sometimes 45-60 seconds faster than station alerting.

Integrate to any CAD





Incident Management

Tablet Command provides the ability to simply drag and drop resources to an assignment.

Have quick access to standard SOP/SOGs within the application with checklists and templates.

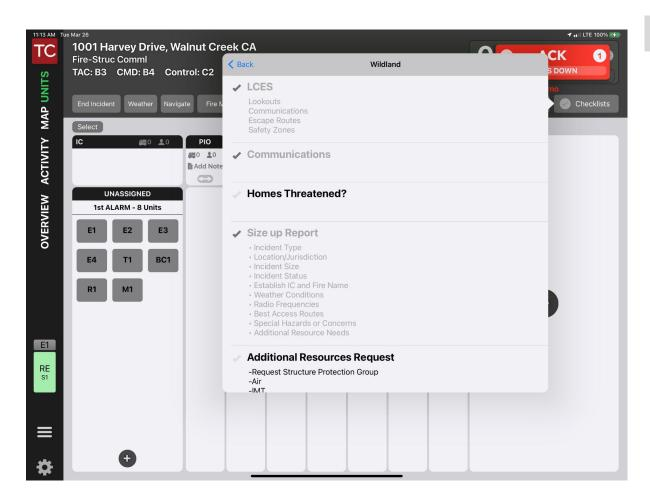
Synchronize with everyone in real-time





Checklists

Checklists can be configured providing reference materials and time stamp your actions.





Map View

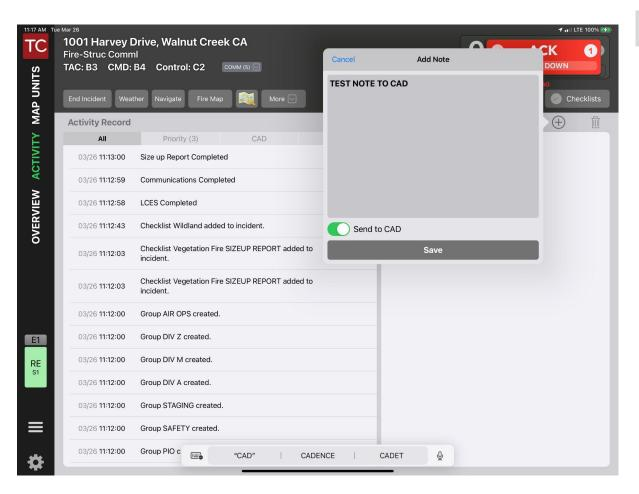
Tablet Command provides a user the ability to simply drag and drop resources to an assignment.





Activity Record

All actions while managing an incident are time stamp, recorded, available to all to view, and able to be exported for your incident reports / narratives.

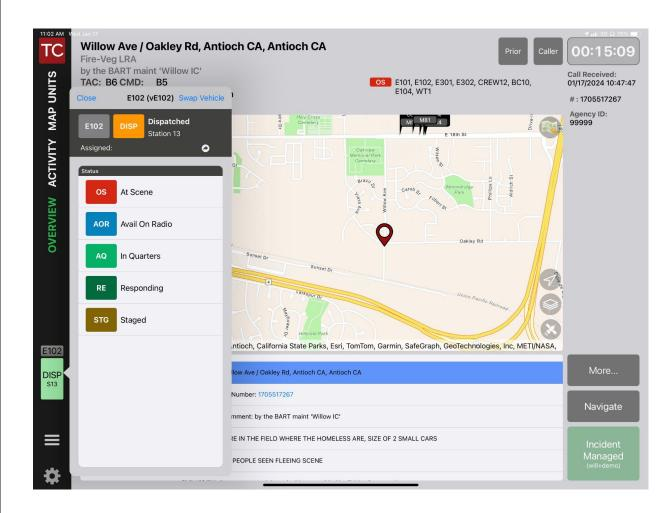




Response and MDT

At a glance, get details regarding the incident including incident location, customized response maps, vehicle locations, CAD notes, and more.

Integrate to 3rd party navigation applications including Waze, Google Maps, Apple Maps and Foreflight Mobile.





Integration

Tablet Command brings everything to one pane of glass.

CAD

Preplans

Multiple AVL Sources

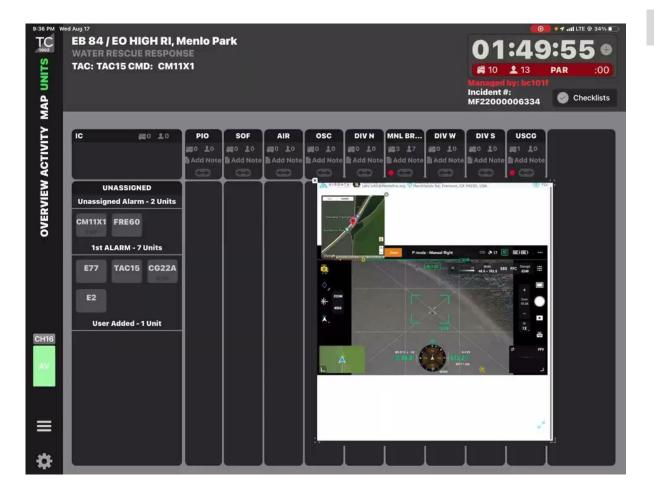
Multiple Staffing Solutions

Aviation Location

Other Data

Drone Video

In-App Audio



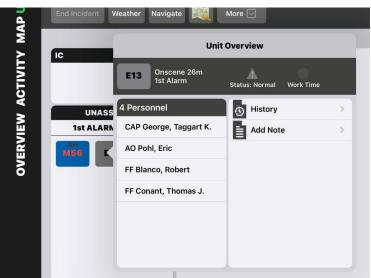


Staffing Integrations

Based off customer requests Tablet Command supports staffing in various ways.

- Telestaff On-Prem
- Telestaff Cloud
- Vector Scheduling
- Aladtec
- ESO
- NetDuty
- First Due
- Google Sheets
- Custom In-House Solutions

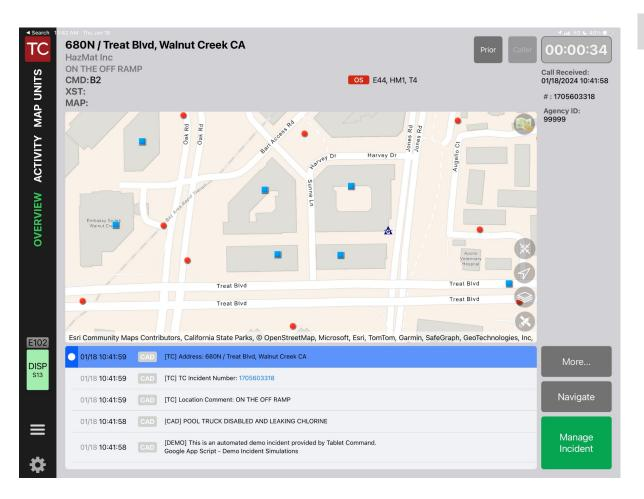






Pre-Plans and Other Data Sources

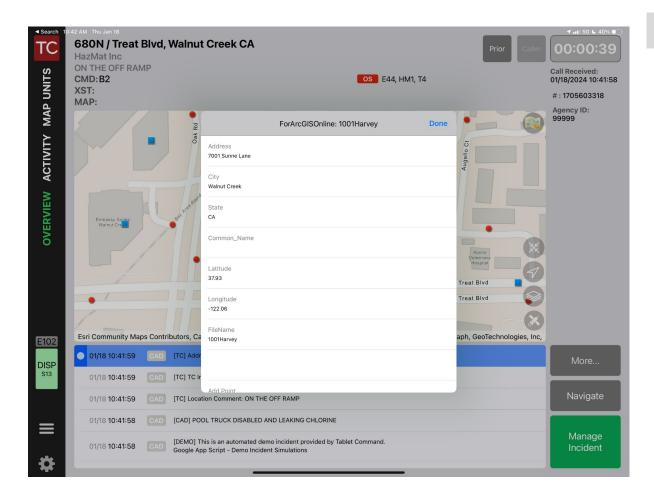
Agencies can support showing pre-plans and pre-plan points on the map.





Pre-Plans and Other Data Sources

Data elements are available for quick inspection.

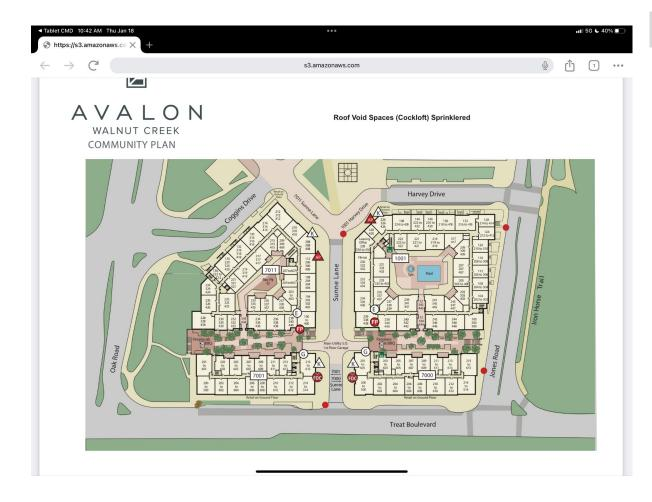




Pre-Plans and Other Data Sources

Pre-Plan PDFs or Image files can be stored locally, via the Web, other applications, or embedded in AGOL as an attachment.

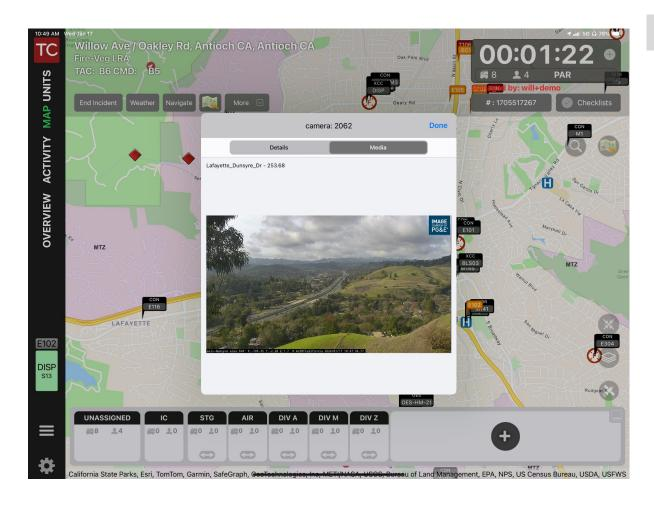
AGOL Attachments support them in offline map package files as well.





Other Data Sources

Other data sources can be incorporated into AGOL to show live camera feeds, traffic data, or anything else that can be displayed geo-spatially in AGOL and consumed by Tablet Command Users.

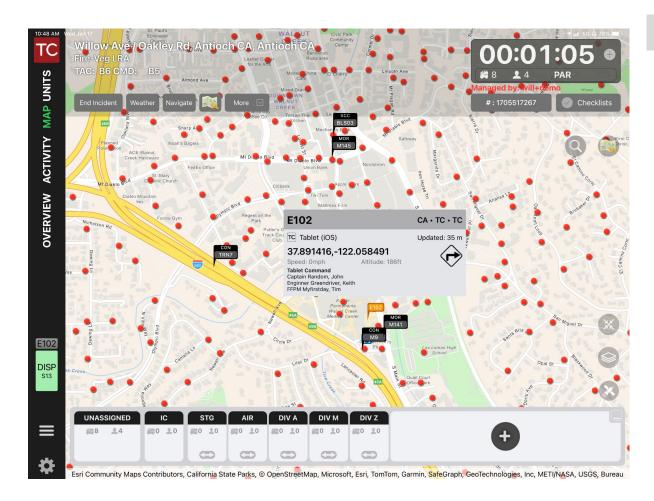




Customized Maps via AGOL

Integrate Esri ArcGIS Online Web Maps and Feature Services for rich data that your agency already has access to.

Utilize dynamic data sources such as MODIS data or Alert California Cameras.

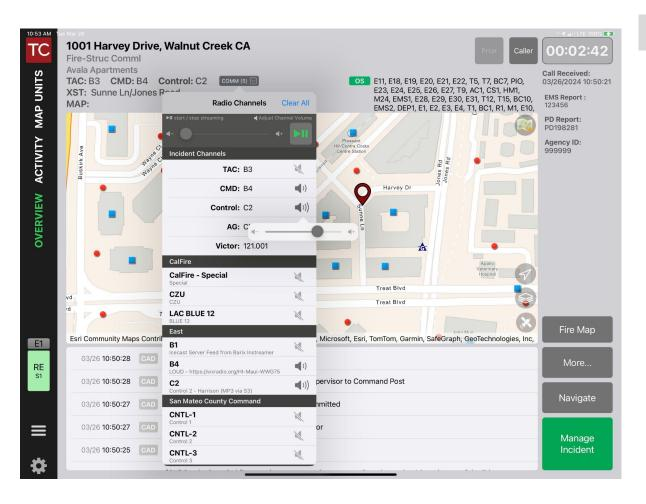




In-App Audio and Complex Comm Plans

Multiple channels assigned in CAD? Not a problem. Tablet Command provides the ability to have CAD assign multiple channels or a comms package as part of the incident.

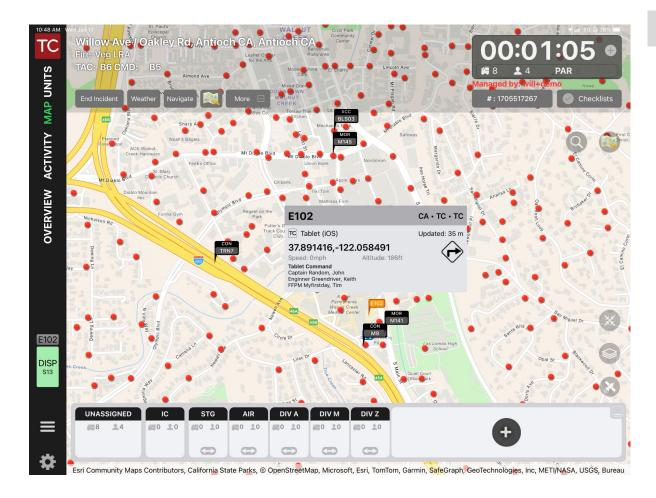
Maintain incident and situational awareness by bringing your audio into Tablet Command.





Shared AVL

Hundreds of agencies providing shared location data with other Tablet Command customers to provide a game changer in the fire service.





Location Integrations

Active Today

- To / From CAD
- Tablet Command
- TC Mobile
- Skymirra
- Samsarra
- Sktrac (Aviation)
- Fleet Complete
- Somewear Labs
- Firemapper
- Esri AGOL
- Direct from Modems: Cradlepoint, Sierra Wireless, Peplink
- RadioMobile

Open To / Customer Requests

- Ascent
- 3AM
- TracPlus
- Ground Control
- Motorola
- ADS-B
- Customer Requests











00:01:30

10/04/2023 10:03:28

sim1696439008

Fire Map

Navigate

Manage

Incident

Call Received:

Agency ID:

999999

SMC - E033 SMC - E0

OS WT108, E17, E72, E15, E327, E357, E1762, E1763,

E1771, E1761, E1765, E1793, E1769, E1680,

SMC - E054

E1760, E1768, E1764, D1640, D2143, E40, E640,

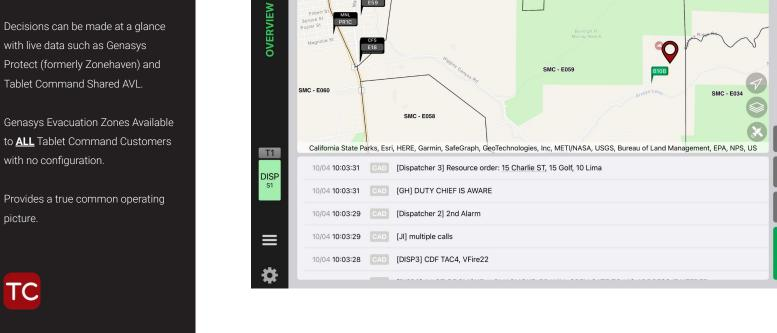
E41, E44, E644, B10B, AA140, C106, T85, T140,

Actionable Data

Decisions can be made at a glance with live data such as Genasys Protect (formerly Zonehaven) and Tablet Command Shared AVL.

to **ALL** Tablet Command Customers with no configuration.

picture.



Higgins Canyon Road, Halfmoon Bay CA

XST: Murray Ranch Road/Purisma Creek Road

HALF MO HMB - E001

E59

10:04 AM

MAP UNITS

ACTIVITY

Fire-Veg-Full Avala Apartments

TAC: VF22

SMC - E077

MAP:

Spruce St

Poplar St



Responding to an Incident

Minimal Information given on strike team responses:

Units Assigned Radio Channel IC Name Location





Shared AVL and Offline Maps

Users are able to view agency vehicle location, shared vehicle location, incident maps, MODIS Satellite Data, and other sources.

Maps can be made via mobile map packages to be available offline with or without connectivity.





The Caldor Incident emphatically proved that Tablet Command improves situational awareness drastically.

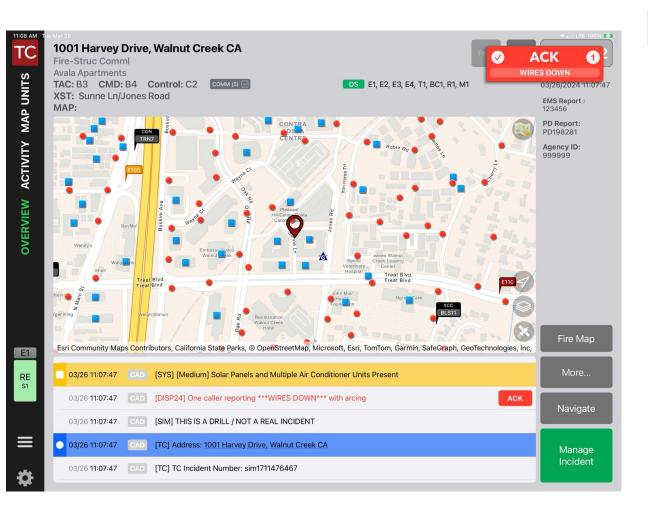
Continue to Innovate

Actively listen to our diverse customer base to gather a wide range of insights.

Innovate beyond the initial requests, applying our expertise to enhance and expand upon the original ideas.

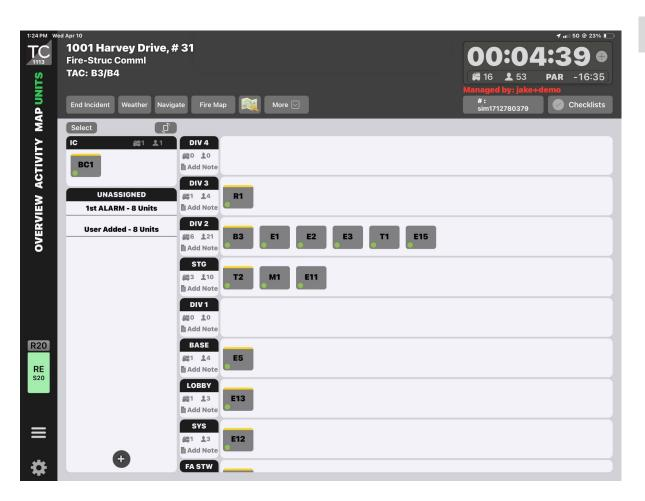
Aim to deliver solutions that not only meet but exceed expectations, providing exceptional value and improving the customer experience.





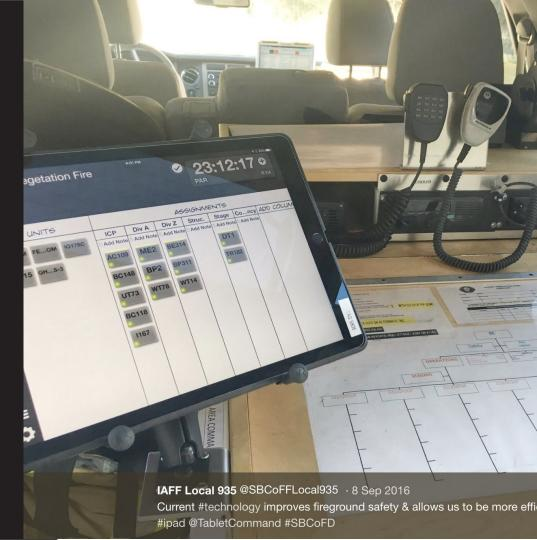
Coming Soon....

Manage Vertically Incident Sharing RapidSOS Reddinet





Demo





Questions...

Does anyone have any questions?

info@tabletcommand.com 877-998-2639

tabletcommand.com



